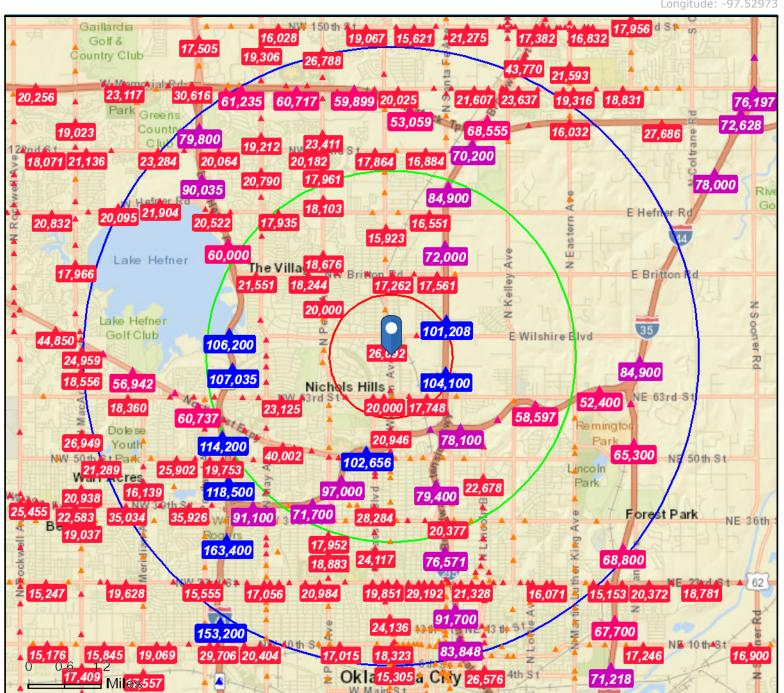


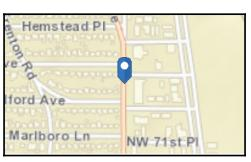
## Traffic Count Map

7318 N Western Ave, Oklahoma City, Oklahoma, 73116 Rings: 1, 3, 5 mile radii

Prepared by Esri Latitude: 35.54626

Longitude: -97.52973





Average Daily Traffic Volume

▲Up to 6,000 vehicles per day

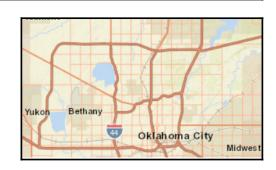
**▲6,001 - 15,000** 

**▲ 15,001 - 30,000** 

▲ 30,001 - 50,000

▲50,001 - 100,000

▲More than 100,000 per day



Source: ©2017 Kalibrate Technologies

©2018 Esri Page 1 of 1